


# Research Project: Cumulative social and economic impacts of CSG development in Toowoomba





# **DATA REPORT**

# INDICATORS OF CHANGE IN TOOWOOMBA AND DISTRICT

Statistical data updated in August 2022

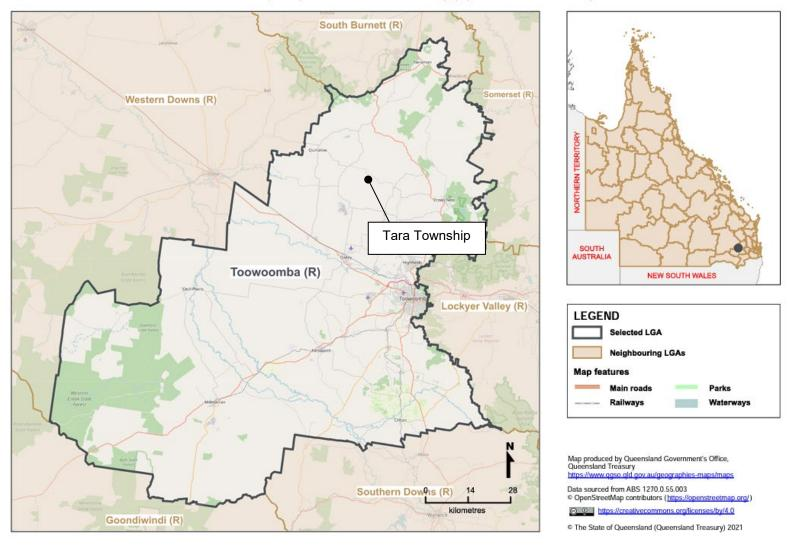
Contact:

**Dr Katherine Witt** | Senior Research Fellow **Centre for Natural Gas** 

The University of Queensland | Brisbane, QLD, 4072 AUSTRALIA

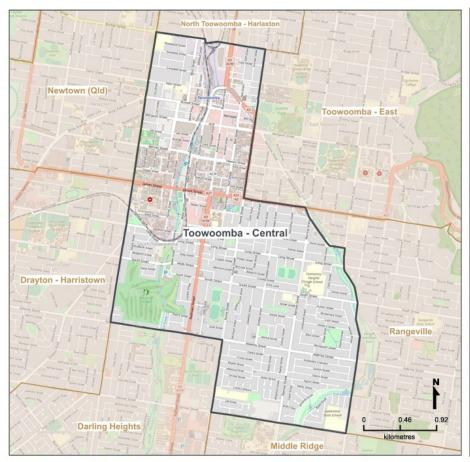
M: +61 7 3346 3442 | E: k.witt@uq.edu.au W: https://natural-gas.centre.uq.edu.au/

# Queensland Local Government Areas (LGA), 2021 - Toowoomba (R) (ASGS Code 36910)



# Toowoomba Local Government Area (LGA) boundary

Source: <a href="https://www.qgso.qld.gov.au/issues/10941/qld-lga-asgs-2021-toowoomba.pdf">https://www.qgso.qld.gov.au/issues/10941/qld-lga-asgs-2021-toowoomba.pdf</a>



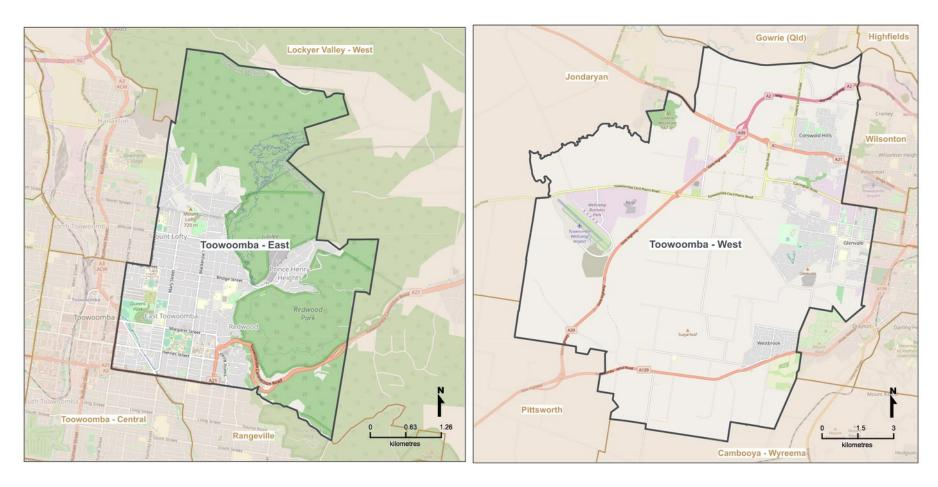
# Highfields Mount Kynoch Lockyer Valley - West North Toowoomba - Harlaxton Wilsonton Toowoomba - East Newtown (Qld) yor Stra

## Toowoomba - Central SA2 boundary

 $\begin{tabular}{ll} \textbf{Source:} & $\underline{https://www.qgso.qld.gov.au/issues/10696/qld-sa2-asgs-2021-toowoombacentral.pdf} \end{tabular}$ 

# North Toowoomba – Harlaxton SA2 boundary

Source: <a href="https://www.qgso.qld.gov.au/issues/10696/qld-sa2-asgs-2021-north-toowoomba-harlaxton.pdf">https://www.qgso.qld.gov.au/issues/10696/qld-sa2-asgs-2021-north-toowoomba-harlaxton.pdf</a>



# Toowoomba – East SA2 boundary

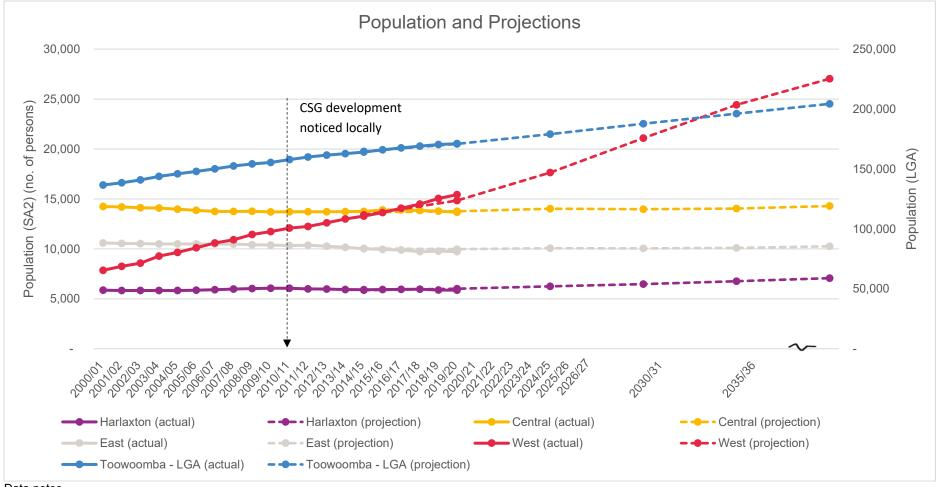
 $\begin{tabular}{ll} Source: $\underline{$https://www.qgso.qld.gov.au/issues/10696/qld-sa2-asgs-2021-toowoomba-east.pdf} \end{tabular}$ 

# Toowoomba - West SA2 boundary

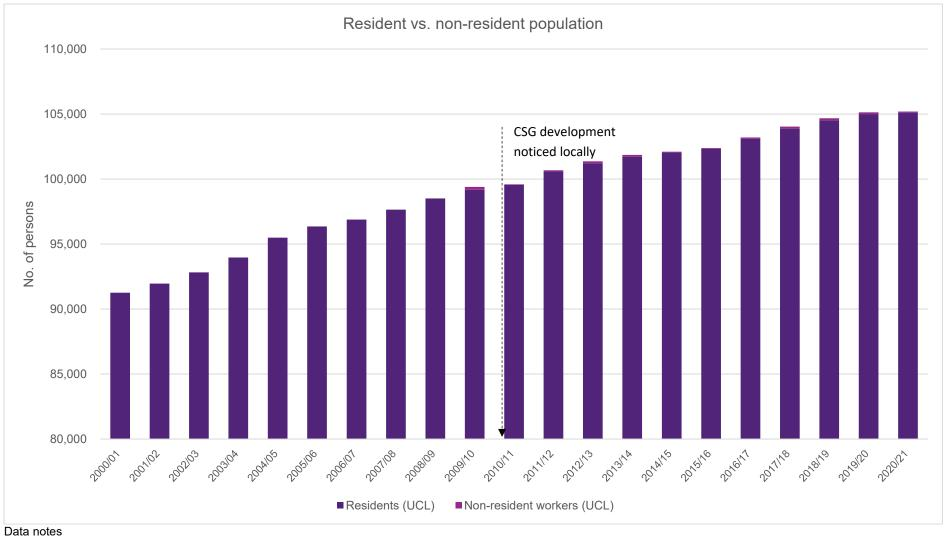
Source: <a href="https://www.qgso.qld.gov.au/issues/10696/qld-sa2-asgs-2021-toowoomba-west.pdf">https://www.qgso.qld.gov.au/issues/10696/qld-sa2-asgs-2021-toowoomba-west.pdf</a>



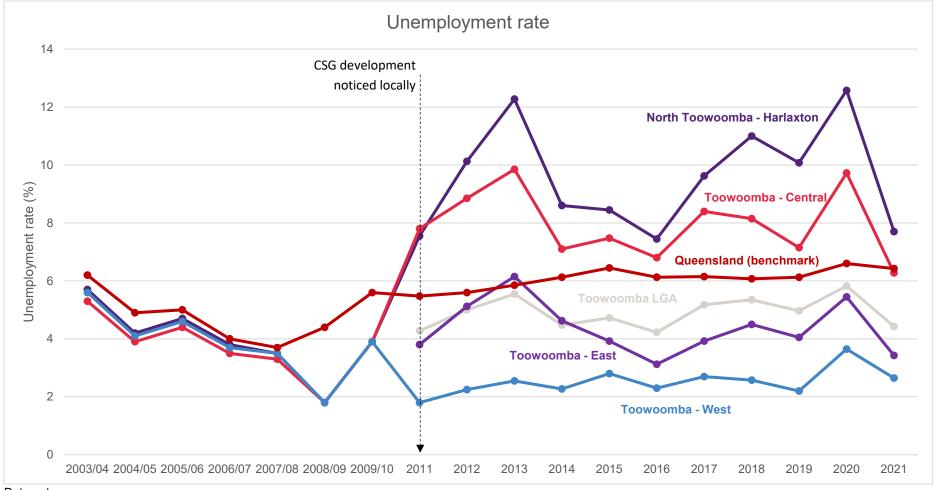
## Toowoomba postcode boundary 4350



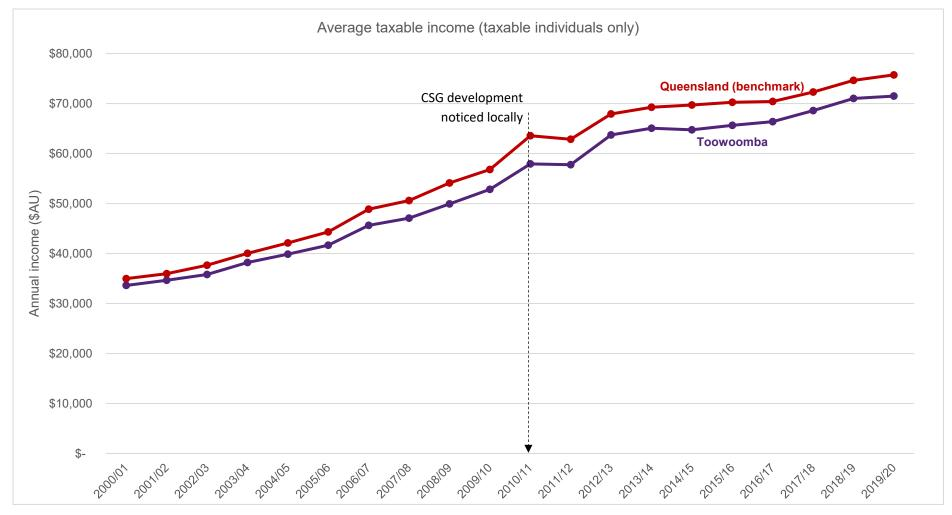
- Data notes
  - SA2 population estimate from the QGSO table 'Estimated resident population by statistical area, level 2 (SA2), Queensland, 2006 to 2021p' (ASGS 2016), http://www.qgso.qld.gov.au/subjects/demography/population-estimates/tables/erp-sa2-qld/index.php
  - Population projections (2018 edition) from QGSO table 'Projected population (medium series), by statistical area level 2 (SA2), SA3 and SA4, Queensland, 2011 to 2041' (ASGS 2016), <a href="https://www.qgso.qld.gov.au/subjects/demography/population-projections/tables/proj-pop-medium-series-sa2-sa3-sa4-qld/index.php">https://www.qgso.qld.gov.au/subjects/demography/population-projections/tables/proj-pop-medium-series-sa2-sa3-sa4-qld/index.php</a>



Population and non-resident worker population estimates for Toowoomba UCL from the QGSO 'Surat Basin Population Report' (ASGS 2016); 2021 version available here: https://www.qqso.qld.qov.au/statistics/theme/population/non-resident-population-queensland-resource-regions/surat-basin



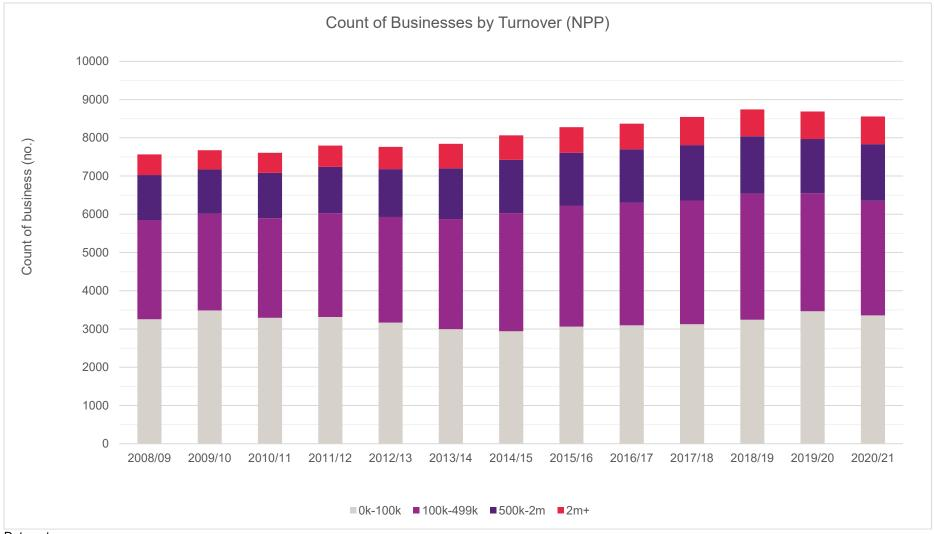
- Unless otherwise indicated, 2004-2008 based on SLA statistical boundaries; Source: QGSO Regional Database Archived dataset 'Labour Force Small Area (Qtr Ended 31 Dec 2002 to Qtr Ended 31 Dec 2008) [DEEWR, Small Area Labour Markets Australia] (ASGC 2001)', <a href="http://www.qgso.qld.gov.au/products/tables/qld-regional-database/index.php">http://www.qgso.qld.gov.au/products/tables/qld-regional-database/index.php</a>
- 2009-2010 data from DEEWR file 'Unemployment salm\_data\_files\_2008-2013'
- Unless otherwise indicated, 2010-2021 based on SA2 statistical boundary; Source: QGSO Regional Database dataset 'Labour Force Small Area (Qtr Ended 31 Dec 2010 to Qtr Ended 31 Dec 2021) [Department of Jobs and Small Business] (ASGS 2016)', <a href="http://www.qgso.qld.gov.au/products/tables/qld-regional-database/index.php">http://www.qgso.qld.gov.au/products/tables/qld-regional-database/index.php</a>



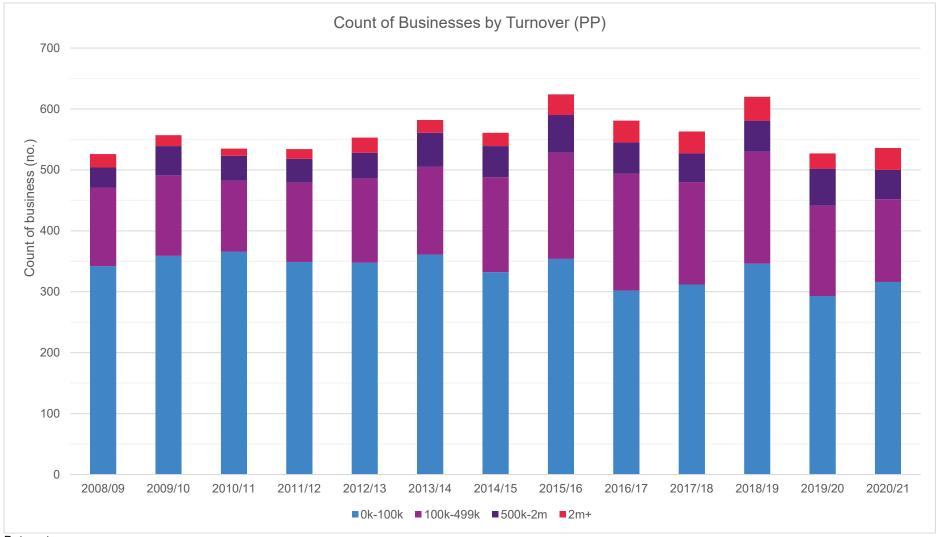
- Source: Australian Taxation Office (ATO), Research and Statistics, <a href="https://www.ato.gov.au/">https://www.ato.gov.au/</a>
- Average taxable incomes reported by ATO until 2009 excluded losses. Averages from 2010 include all taxable incomes including incomes of zero and losses.
- Data relates to Toowoomba postcode 4350
- Original data no discounting applied
- Due to ATO data publishing cycles, 2020/21 data will be included in the 2022 Toowoomba booklet



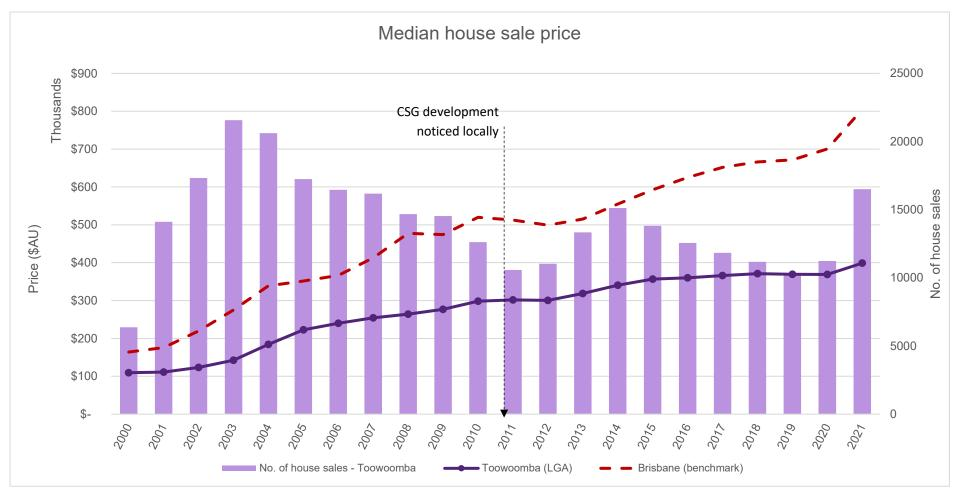
- Source: Australian Taxation Office (ATO), Research and Statistics, <a href="https://www.ato.gov.au/">https://www.ato.gov.au/</a>
- Average taxable incomes reported by ATO until 2009 excluded losses. Averages from 2010 include all taxable incomes including incomes of zero and losses.
- Data relates to Toowoomba postcode 4350
- Original data no discounting applied
- Due to ATO data publishing cycles, 2020/21 data will be included in the 2022 Toowoomba booklet



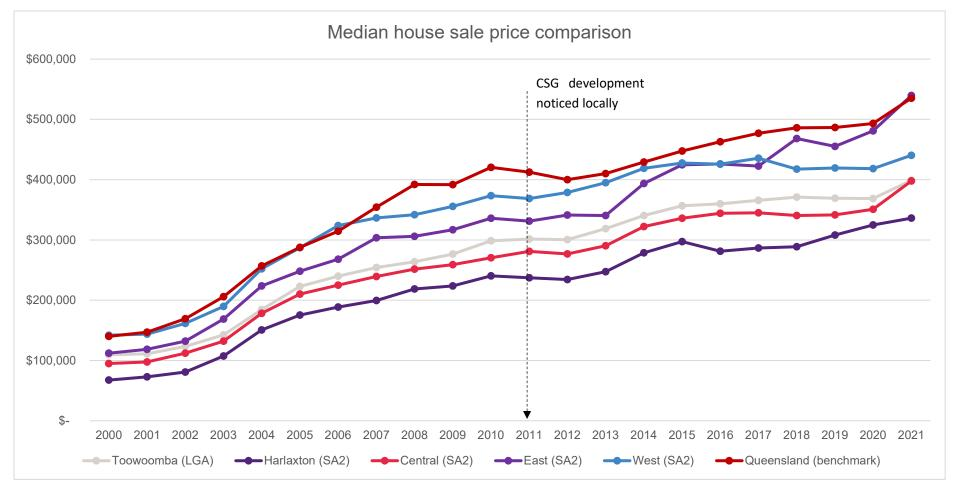
- Source: Australian Bureau of Statistics, Cat. 8165, https://www.abs.gov.au/
- Composite of data based on SA2 (Darling Heights, Drayton Harristown, Middle Ridge, Newtown (Qld), North Toowoomba Harlaxton, Rangeville, Toowoomba Central, Toowoomba East, Toowoomba West, Wilsonton) statistical boundary



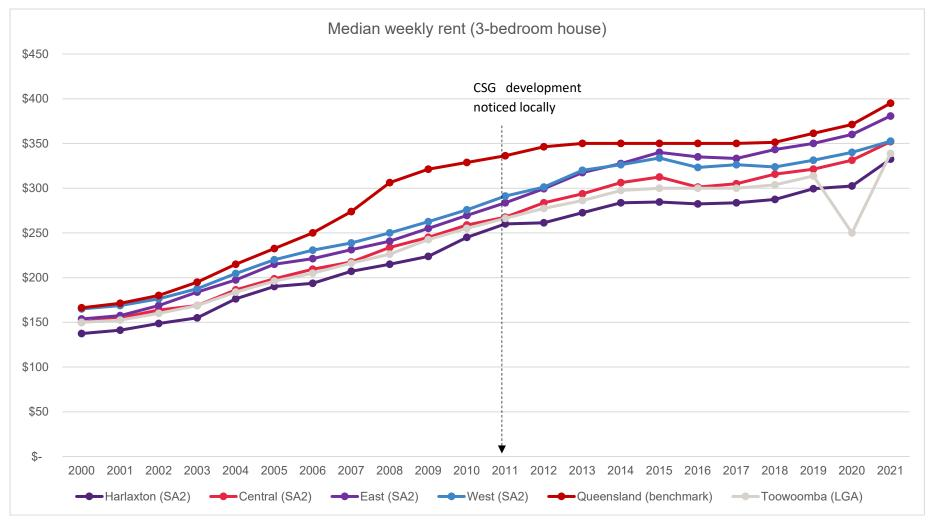
- Source: Australian Bureau of Statistics, Cat. 8165, https://www.abs.gov.au/
- Composite data based on SA2 (Darling Heights, Drayton Harristown, Middle Ridge, Newtown (Qld), North Toowoomba Harlaxton, Rangeville, Toowoomba Central, Toowoomba East, Toowoomba West, Wilsonton) statistical boundary



- Source: QGSO Regional Database dataset 'Residential land and dwelling sales (Year Ended 30 Sep 2000 to Year Ended 31 Dec 2021) [DNRM] (ASGS 2016 for 2000-2020; ASGS 2021 for 2021)', <a href="http://www.qgso.qld.gov.au/products/tables/qld-regional-database/index.php">http://www.qgso.qld.gov.au/products/tables/qld-regional-database/index.php</a>
- Median house sale price and house sales based on Toowoomba LGA statistical boundary



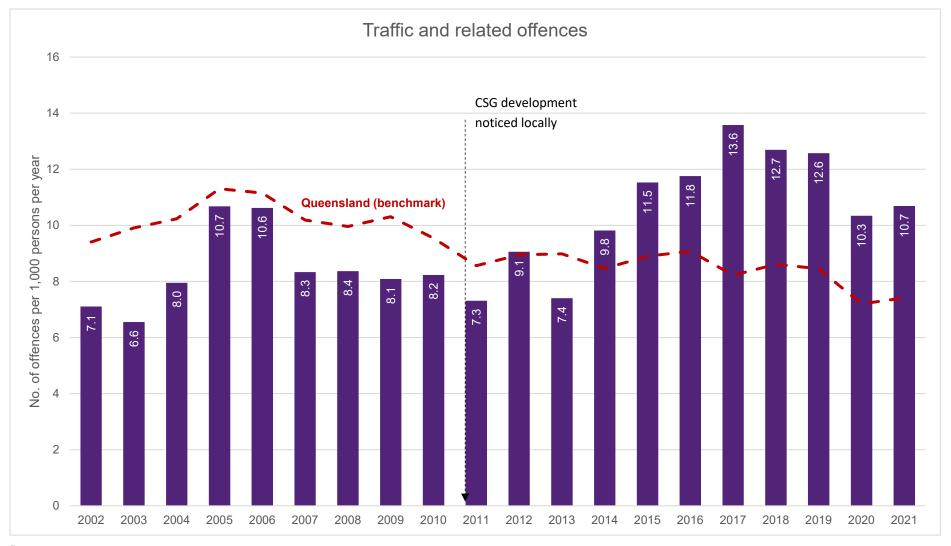
- Source: QGSO Regional Database dataset 'Residential land and dwelling sales (Year Ended 30 Sep 2000 to Year Ended 31 Dec 2021) [DNRM] (ASGS 2016 for 2000-2020; ASGS 2021 for 2021)', <a href="http://www.qgso.qld.gov.au/products/tables/qld-regional-database/index.php">http://www.qgso.qld.gov.au/products/tables/qld-regional-database/index.php</a>
- Unless otherwise indicated, median house sale price and house sales based on SA2 statistical boundaries



- Source: QGSO Regional Database dataset 'Median rent (Year Ended 30 Sep 1990 to Year Ended 31 Dec 2021) [RTA] (ASGS 2016 for 2000-2020; ASGS 2021 for 2021)', <a href="http://www.qgso.qld.gov.au/products/tables/qld-regional-database/index.php">http://www.qgso.qld.gov.au/products/tables/qld-regional-database/index.php</a>
- Unless otherwise indicated, rent value data based on SA2 statistical boundaries

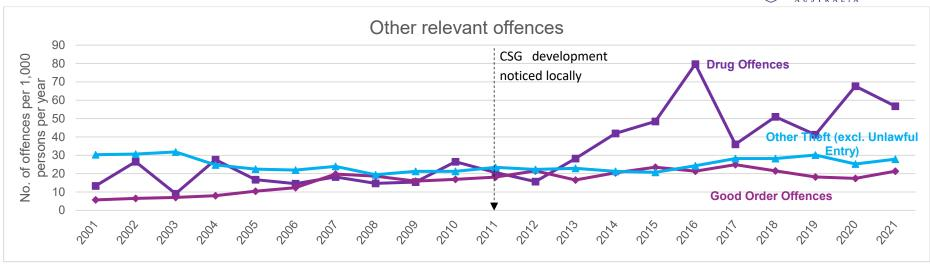


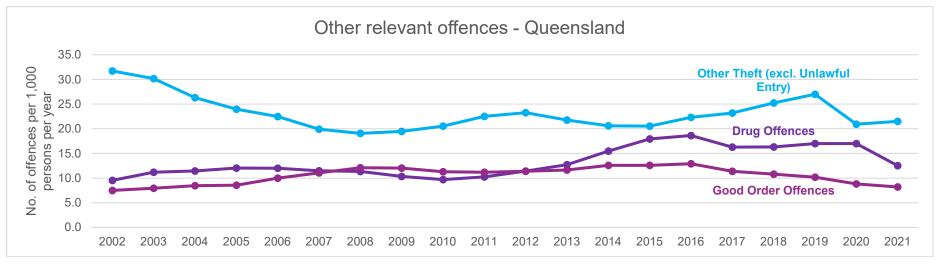
- Source: QGSO Regional Database dataset 'Building Approvals (Jul 2001 to Dec 2021) [ABS 8731.0] (ASGS 2016 for 2000-2020; ASGS 2021 for 2021)', http://www.qgso.qld.gov.au/products/tables/qld-regional-database/index.php
- Data based on Toowoomba LGA statistical boundary
- Approvals shown for private buildings only; public developments are excluded



- Source: Queensland Police Service (QPS), https://www.police.qld.gov.au/maps-and-statistics
- Crime rate data (per 100,000 people) obtained by QPS Division and Queensland State; data was adjusted to be presented as number of offences per 1,000 people per year

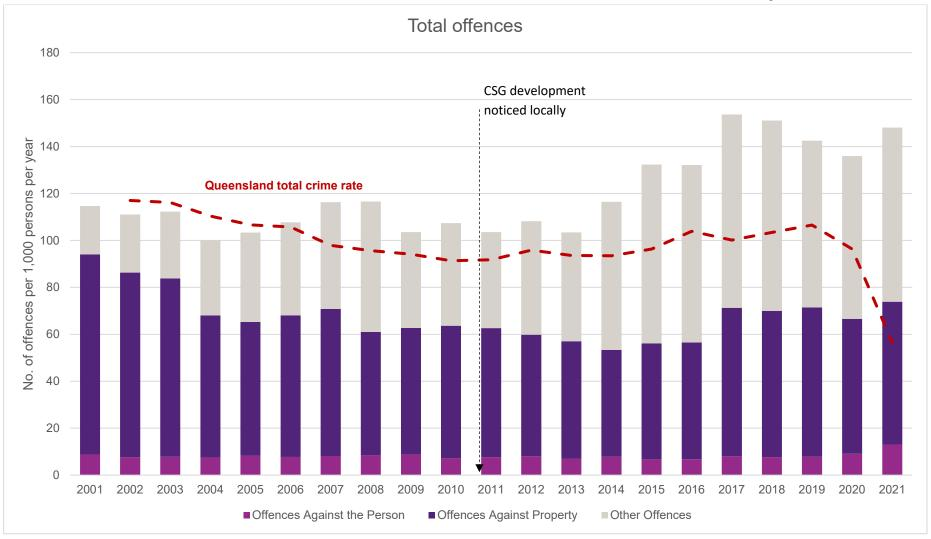






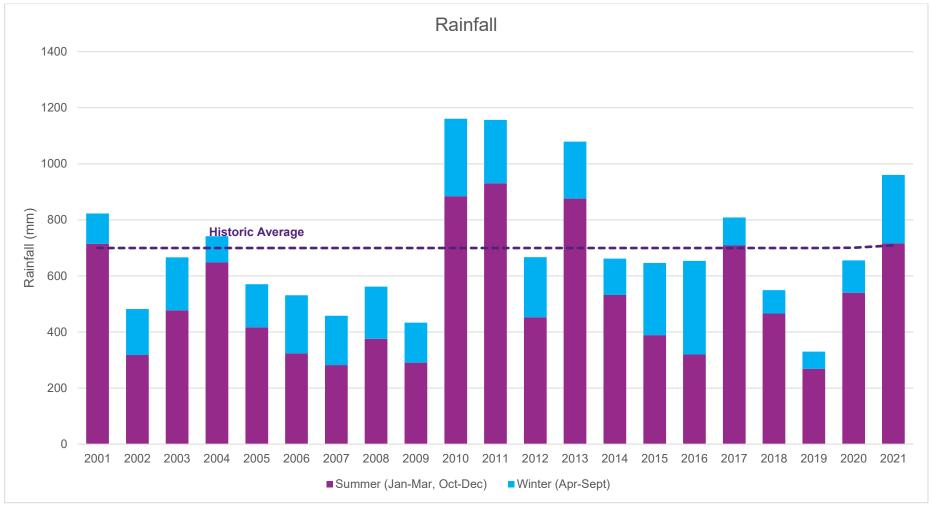
- Source: Queensland Police Service (QPS), https://www.police.qld.gov.au/maps-and-statistics
- Crime rate data (per 100,000 people) obtained by QPS Division and Queensland State; data was adjusted to be presented as number of offences per 1,000 people per year





- Source: Queensland Police Service (QPS), https://www.police.qld.gov.au/maps-and-statistics
- Crime rate data (per 100,000 people) obtained by QPS Division and Queensland State; data was adjusted to be presented as number of offences per 1,000 people per year





- Source: Bureau of Meteorology Climate Data online, http://www.bom.gov.au/climate/data/
- Rainfall observations reported for Toowoomba Airport Rainfall Station



# **Contact details**

## **Dr Katherine Witt**

M +61 3346 3442

E k.witt@uq.edu.au

W https://natural-gas.centre.uq.edu.au/

CRICOS Provider 00025B • TEQSA PRV 12080